

# **Contents**



1.	Proposed Subscription & Open Offer	(3-4)
2.	Illustrative Use of Funds	(5)
3.	8 Year Track Record	(6)
4.	FIC Strategy Summary	(7)
5.	Significant Business Opportunities for FIC	(8)
6.	Falkland Islands - Background Information	(9)
7.	Falkland Islands - Hydrocarbon discoveries	(10)
8.	Falkland Islands - Hydrocarbon exploration continues	(11)
9.	Property Development Opportunities	(12)
10.	Sites for Development - Summary	(13)
11.	Aerial view of Stanley & Harbour	(14)
12.	Sites for Development - photos	(15 -22)
13.	Maps of FIC sites	(23 -24)
14.	FIPASS temporary port in East Stanley	(25)

# **Proposed Subscription & Open Offer**



- Subscription for ordinary shares to raise £8m at 320p per share from Blackfish Capital
- Open offer to raise further £2m from existing shareholders
  - Same pricing as Placing
  - 1 new share offered for every 15 held
  - All FKL Directors participating
  - Excess applications will be accommodated to secure full £2m
  - FKL to have ability to place balance in event of under-subscription
- Blackfish supportive of providing further project related equity and debt finance
- Subject to shareholder approval
- Use of Funds :
  - " to develop the Group's assets in the Falkland Islands in anticipation of the growth in the economy which the Board believes will follow from recent hydrocarbon discoveries"

# Proposed Subscription & Open Offer



# **FKL Share Capital**

Share capital	No. of shares	Post Placing
FKL Existing share capital	9,297,567	74.9%
Subscription of £8m	2,500,000	20.1%
Open offer to raise £2m	619,837	5.0%
New issued share capital post transaction	12,417,404	100.0%

#### **Illustrative Use of Funds**

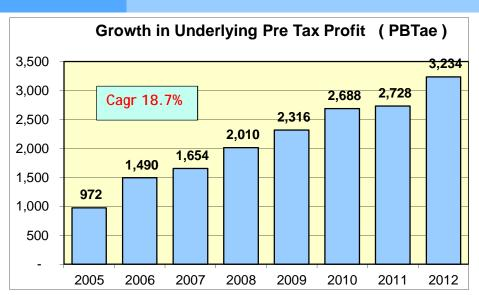


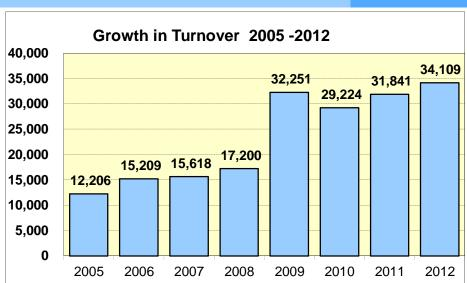
Indicative Capital Cost	£m
Increased investment in existing operations	1.0
Warehouse Park - Airport Road	4.0
Residential units - Fitzroy Road	1.5
Offices for lease	3.5
Indicative Capital Outlay	10.0

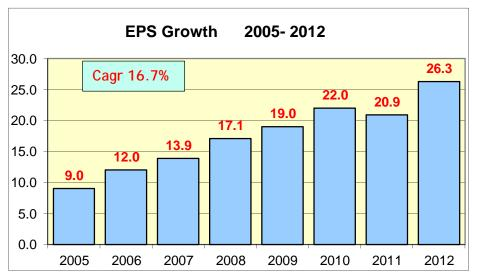
Capital investment shown above is illustrative and will be the subject of further evaluation.

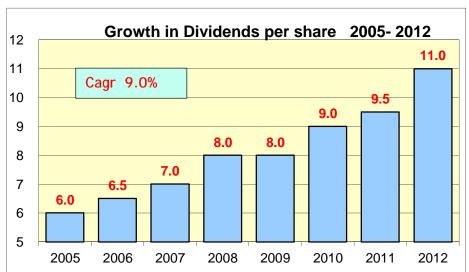
#### FKL - 8 Year Track Record











### **FIC Strategy Summary**



- Significant opportunities abound
- FIC uniquely positioned with freehold development sites in Stanley
- Equity injection of £10m provides initial risk capital
- Bank debt will follow as property investments generate revenue
- Investment will enable FIC to exploit available opportunities
- Work needs to commence NOW to maximise returns given lengthy supply chain
- Additional management being recruited to implement strategy

#### Significant business opportunities for FIC



- Provision of facilities for Oil Services companies utilising existing FIC freehold land in Stanley
  - Warehouse / Storage yards : Secure modern facilities for parts and to support maintenance activity offshore
  - Offices Modern, connected, H&S compliant offices space required for oil industry
  - Accommodation purpose built units for long stay staff
- Joint venture with Trant Construction South Atlantic Construction Company (SACC)
  - Initial fast track construction of Oil Services infrastructure as above
  - Bidding for FIG and private sector construction and engineering contracts
- Agency opportunities providing Falkland Islands representation for international groups
- Deep water port initial work on private sector solution in progress

#### Falkland Islands - Background information



Land area
 4,700 sq miles - Half size of Wales

GDP GDP c.£100m (£60m of which is derived from fishing)

Population (2006) Stanley - 2,115

MPA (civilian) 477

Camp - <u>363</u>

Total <u>2,955</u> (Estimate 2012: 3,100)

Government Self-governing overseas territory

Foreign policy/Defence - HM UK Government responsibility

Government ('FIG') - Substantial accumulated reserves £100m

Substantial surplus 2010/11 - £19.4m

2011-12 - f14.5m

Due to tax on oil workers taxes and buoyant fishing Capital spending programme - £26m for three years

#### Falkland Islands - Hydrocarbon Discoveries



- Sea Lion discovery by Rockhopper Exploration Plc ("Rockhopper")
  - 200km North of Falkland Islands, in 450m of water
  - 90% chance of successful development
  - 355m bbls net recoverable to Rockhopper
  - Plateau production rate 70,000 barrels of oil per day
  - Gross capital cost of \$4.825bn of which \$2bn prior to first oil
    - Gross cost includes \$2.4bn for 34 wells
  - Annual operating costs \$171m pa, \$39m pa onshore
- Sea Lion : Rockhopper draft timetable
  - Field Development Plan Q1 2013
  - Commence drilling 2014
  - First oil produced 2016
- Estimated FIG royalty and tax revenues \$8bn over life of field
- "Significant" Gas condensate discovery at Darwin prospect by Borders & Southern
   Petroleum ("Borders & Southern") in April 2012

### Falkland Islands - Hydrocarbon Exploration Continues



- 1. Southern Basin Exploration drilling
  - a) Borders & Southern Stebbing well in progress (1.3bn bbl resource potential)
  - Falkland Oil & Gas
     Loligo well follows Stebbing in July 2012 (4.7bn bbl resource potential)
     Second well -Scotia (1.1bn bbl potential) or Nimrod (1.5bn bbl potential) or 2<sup>nd</sup> well on Loligo
- 2. Southern Basin Seismic
  - Borders & Southern raised cash for further 3D seismic
- 3. Northern Basin Development and further exploration
  - a) Rockhopper has identified multiple further prospects/leads and Johnson Gas discovery
  - b) Desire Petroleum (mkt cap £80m) have an interest in Sea Lion
  - c) Argos Resources (mkt cap £36m)

Both Desire and Argos have identified prospects for further work



# Property development opportunities

# FIC: Sites for development



Site	Location & size	Development Potential
Airport Road/FIPASS (slide 15)	FIPASS area -11.0 acres	Warehousing
Fitzroy Road (slide 16)	North boundary of FIC complex, Central Stanley	Planning for 13 houses
YPF (former depot) (slide 17)	Central Stanley -2.25 acres	Prime site for high density housing / offices
East Jetty (slide 18)	Waterfront Stanley - 3.0 acres	FIC warehousing - prime site for re-development
Gordon Lines/ "Coastel" Road (slide 19)	FIPASS area -7.5 acres	Warehousing & lay down areas
Fairy Cove (slides 20 & 21)	North side of Stanley Harbour - 301 acres	Adjoins site for proposed new deep water port at Navy Point
Dairy Paddock (slide 22)	Western Stanley -36 acres	Planning for 350 houses

# Aerial view of Stanley & Harbour





# Airport Road site looking towards FIPASS and the harbour





# Rear of FIC Complex - Fitzroy Road - with planning permission





# YPF site East Stanley: (2.25 acres)






### Aerial View of Crozier Place and East Jetty Site





# Gordon Lines / "Coastel" Road site (7.5 acres)





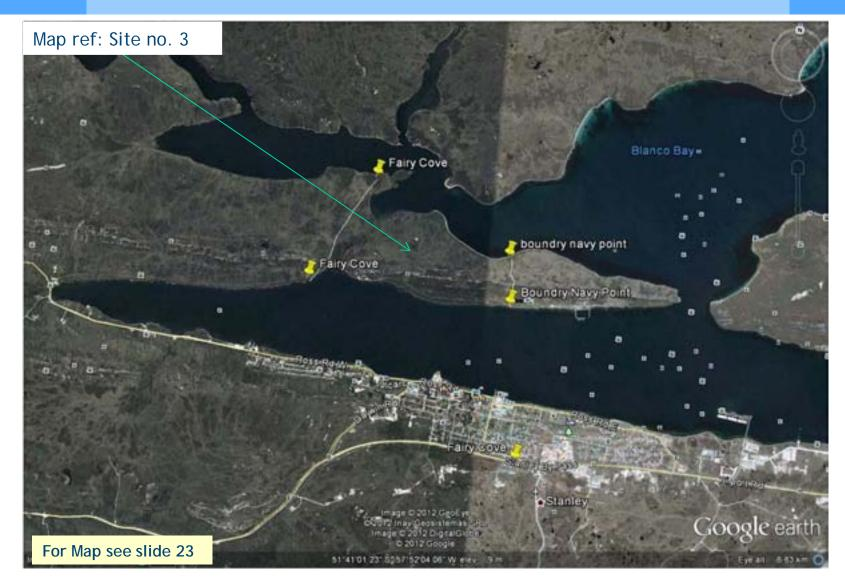
# Fairy Cove site looking West (301 acres)





### Aerial View of Stanley Harbour showing Fairy Cove





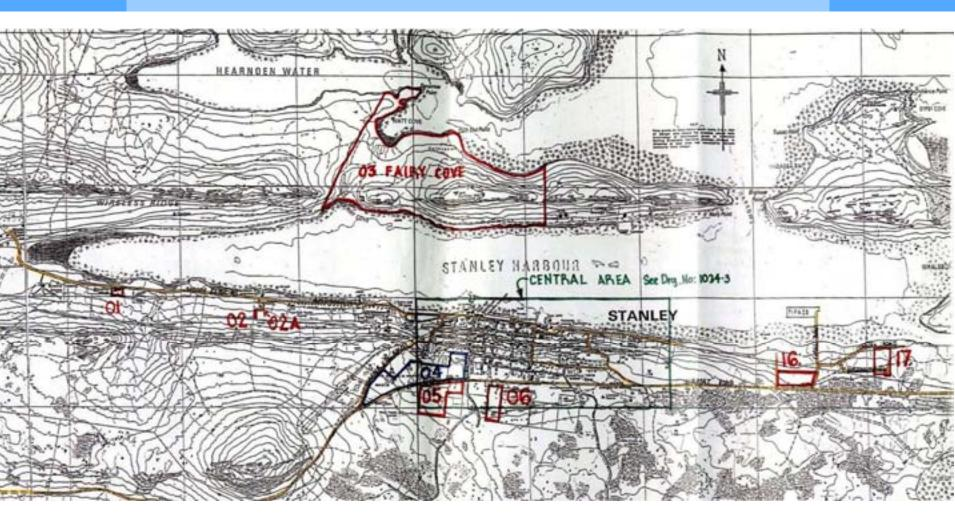
# Dairy Paddock looking North East (36 acres)





# Map of Principal FIC sites in Stanley area





Scale: 1:12,500

### Close Up Map of FIC Sites in Central Stanley





Scale 1: 2500

# FIPASS - Temporary Port in East Stanley







Falkland Islands Holdings plc - June 2012